ASX ANNOUNCEMENT 15 November 2021



VIKING PANS MORE GOLD IN STEP-OUT HOLES NORTH OF HISTORIC FIRST HIT MINE WORKINGS

- Gold sighted in 3 additional drillholes as part of First Hit North drill programme
 - VKRC0066: 76-78m downhole, intersected ~680m north of historic First Hit underground mine workings
 - VKRC0007: 14-15m downhole, intersected ~220m north of historic First Hit underground mine workings
 - VKRC0008: 64-66m downhole, intersected ~220m north of historic First Hit underground mine workings
- Total of 5 holes out of the 31 holes of this program drilled to date have now returned visible gold as part of the 6,500m 65-hole programme
- These three latest drillholes form part of the First Hit North target area which is the first of the five targets to be tested as part of the drill programme
- 31 drill holes for 2,697m (41%) completed to date
- First assay results forecast to be received late November/early December subject to laboratory turnaround

Viking Mines Limited (ASX: VKA) ("**Viking**" or "**the Company**") is pleased to report the observation of more visible gold in Reverse Circulation (RC) drill chips from 3 separate drillholes at the First Hit North prospect. This drilling has been completed as part of the Company's ~6,500m, ~65 hole RC drilling programme¹ at the flagship First Hit Project ("First Hit" or "the Project"), 50km west of Menzies in the WA Goldfields. The Company notes this is based on a visual inspection only and the RC samples are yet to be assayed or analysed.

The visible gold observed in these additional drill holes provides further support to the potential for new mineralised shoots in conjunction with the visible gold seen previously in drill holes VKRC0009 and VKRC0023². The primary objective of the current programme is to identify and define new shoots along strike from the historic high-grade First Hit mine workings and the presence of more visible gold is an encouraging re-affirmation.

Hole VKRC0066 is an additional hole (not part of the original 65-hole programme) designed in the field to test the potential down plunge shoot position (Figure 3) ~680m north of the historic mine workings. The hole was drilled to follow up 40m to the south and 40m below the visible gold observed in hole VKRC0023² 720m north (Figure 2) of the historic mine workings. Visible gold has been observed at the predicted position 76-78m downhole in both a coarse RC chip fragment and material subsequently panned from RC chip spoils (Figure 1).

Holes VKRC0007 and **VKRC0008** are up dip of hole VKRC0009 (Figure 3) and have been panned as part of ongoing follow up review of the drilling completed to date. Gold has been observed between 14-15m and 64-66m downhole respectively. The presence of gold signifies that the mineralised structure is still present and supports the placement of the RC holes following up diamond drillhole VDD016³ which returned 1m at 13.52g/t Au.





Commenting on the progress of the RC drilling programme and identification of more visible gold, Viking Mines Managing Director & CEO Julian Woodcock said *"I am encouraged by the identification of additional visible gold in the RC drilling programme at the First Hit Project."*

"In conjunction with the gold seen in earlier drill holes, this is a positive indication of the potential to discover additional mineralised shoots away from the historic First Hit mine."

"In particular, the presence of visible gold from VKRC0066 below and to the south of RC drillhole VKRC0023 further supports the potential for a new shoot ~700m north of the historic First Hit mine workings.

"Equally promising is the visible gold observed in VKRC0007 and VKRC0008 ~220m north of First Hit, which lends support to the sighting of gold in VKRC0009 and the earlier step out hole, VDD016 which returned 1.0m at 13.52g/t Au."

"The additional sighting of gold during the ongoing drilling programme reaffirms that our exploration theory is on target. I remain confident that our strategy to identify additional shoots is robust and we look forward to results in this underexplored area along strike."




Figure 1: Visible gold observed in hole VKRC0066 from 77-78m downhole. A: visible gold panned from RC spoils, B: 15mm RC chip of quartz vein with visible gold. C: Zoom in image of visible gold in RC chip.



DRILLHOLE DETAILS & PROGRAMME UPDATE

Gold has been sighted in holes VKRC0066, VKRC0007 and VKRC0008 as part of the ~6,500m RC drill programme which commenced at the start of October¹. Drilling is focussed on testing five target areas to identify new mineralised shoots. These three drillholes form part of the **First Hit North** target area which is the first of the five targets to be tested.

Panning of RC samples has been completed to remove the lighter minerals and expose denser fine-grained gold forming a 'tail' up to 5mm long in VKRC0066, a point of gold up to 3mm in VKRC0008 and multiple flecks of gold in VKRC0007. Gold is typically associated with varying quantities of quartz and sulphide minerals (dominantly pyrite).

VKRC0066 was designed in the field by Viking geologists in response to sighting gold in hole VKRC0023². Holes VKRC0066 and VKRC0067 were planned on a section line 40m south of hole VKRC0023 to test for mineralisation in the down plunge position, assuming the same orientation of mineralisation observed at First Hit (Figure 3). Gold has been observed over two 1m intervals from 76-78m downhole (Figure 1). Initially gold was sighted in in an RC chip and subsequently panned (Figure 4) from both metre intervals. Quartz and sulphide minerals are associated with the gold and are of the same style as that seen in the diamond drilling completed by Viking earlier this year. The significance of this observation is that it extends the known position of gold 40m south of hole VKRC0023¹ (Figure 2 & Figure 3).

VKRC0007 & VKRC0008 are the two holes drilled on a section line encompassing hole VKRC0009 (Figure 2 & Figure 3) where visible gold was panned² from an interval between 98-100m. After observing gold in hole VKRC0009, Viking's geologists panned selected intervals at the expected target depths with the objective of identifying mineralisation. Visible gold has been panned from the RC chips from composite samples at depths of 14-15m downhole for VKRC0007 and 64-66m downhole for hole VKRC0008. The gold is associated with quartz and minor sulphides as with the previous drilling. The observation of gold up dip from hole VKRC0009 gives support to the ongoing drill strategy and theory of additional mineralised shoots on the First Hit structure.

Drill Programme Status

To date, 31 holes have been completed for 2,697m. All holes have been completed at the First Hit North Prospect except for VKRC0016 (suspended due to located too far West) and VKRC0018 (on hold while assessing depth and target). The rig has moved to the Twin Peaks Prospect where 3 holes out of 9 planned holes have been completed. The rig will move to the First Hit South Prospect next.

Drilling was recently paused for 1 week due to a mechanical breakdown associated with the compressor, but resumed on 13 November 2021. At the current rate of productivity, the programme is forecast to be completed by early December. All samples from the completed drillholes have been delivered to the laboratory across 2 batches. First assay results are forecast to be received late November/early December subject to laboratory turnaround.










Figure 2: Map showing the location of drilled and undrilled Viking RC drillholes as part of the 2021 RC drill programme. Note location of RC holes with visible gold panned from RC chips. VKRC0007 & VKRC0008 and VKRC0066 220m north and 680m north respectively from the historic First Hit mine workings.

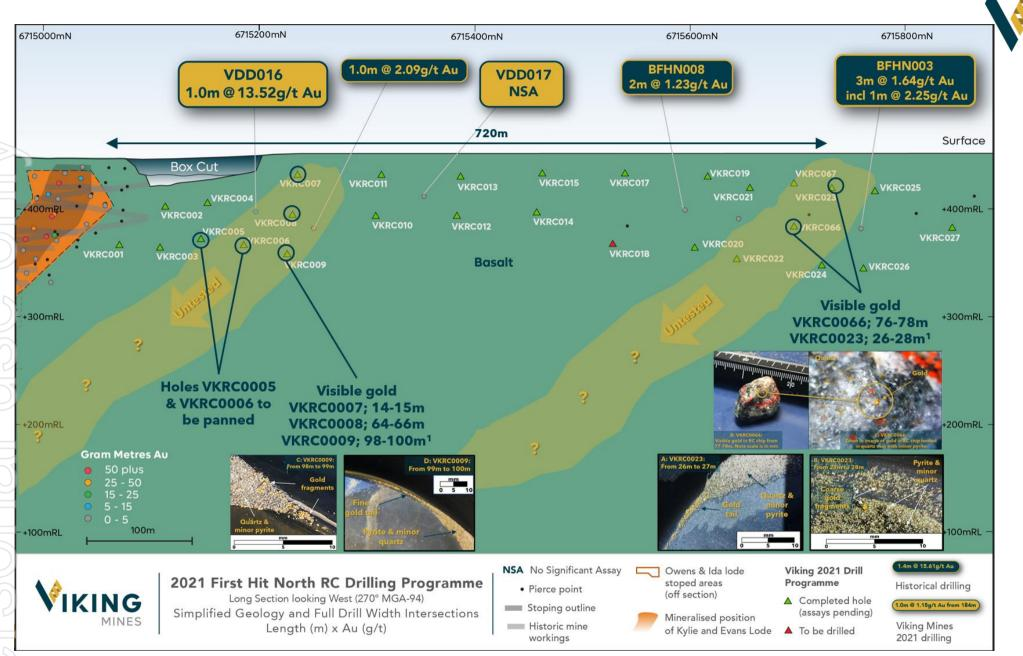


Figure 3: Long section showing location and status of RC drilling programme with completed drillholes shown and location of visible gold observed in RC drill chips. No assays have been received to date for this RC drill programme. The plunge outline of the First Hit shoot and has been superimposed over the areas where visible gold has been seen to illustrate the potential scale and orientation of shoots being explored for. This technique is used by Viking to plan drillholes and determine priorities for further investigation.



Figure 4: Viking geologists panning RC chips on hole VKRC0066.

NEXT STEPS

The following priorities are underway at First Hit:

- Panning to be completed on holes VKRC0005 & VKRC0006 to look for gold down to the south of hole VKRC0009
- Continue drilling and execute the drill programmes as planned, with routine shipment of samples to the laboratory for analysis
- Review of current data in 3D to determine if further holes are warranted as part of this phase of drilling
- Review of analytical protocols for intervals with visible gold to ensure most representative analysis methods are used (Photon assay techniques vs fire assay)
- Review available drill results and information received to date with existing geological data to plan a potential larger step out traverse 200-500m further North of current drill extents for First Hit North prospect (>1000m from the historic First Hit mine workings)

END

This announcement has been authorised for release by the Board of the Company.

Julian Woodcock Managing Director and CEO **Viking Mines Limited**

For further information, please contact: Viking Mines Limited Sarah Wilson - Company Secretary 08 6245 0870

- ¹ ASX Announcement of 7 October 2021 Viking commences RC drilling on high priority targets
- ² ASX Announcement of 1 November 2021 Viking sights visible gold in RC drilling 720m North of historic First Hit gold mine
- ³ ASX Announcement of 30 August 2021 Viking Diamond Drilling delivers high-grade results of up to 71g/t Au & identifies new target



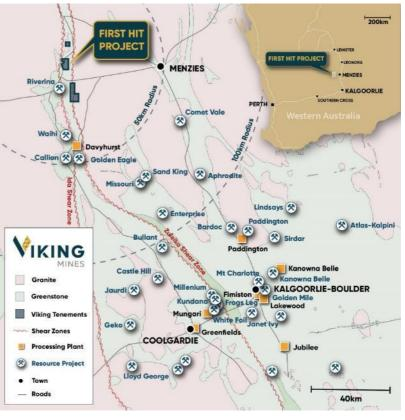
ABOUT VIKING MINES

Viking Mines is a gold focussed company with the **First Hit Project** located 150km NW of Kalgoorlie in Western Australia being the primary asset under exploration.

have an aggressive Vikina exploration strategy to explore for high grade gold occurrences and discover ounces along fertile gold structures. The historically mined, First Hit gold mine is the focus of Vikings activity to deliver on this strategy. Rapid advancement and exploration are occurring to explore, discover and develop gold ounces at the Project. The strategy will generate shareholder value through the discovery of new gold resources.

First Hit Project, Western Australia

The **First Hit Project** is centred around the historic high-grade First Hit gold mine situated along the prospective Ida and Zuleika Shear zones in the Eastern



Goldfields of Western Australia. The Project incorporates ~28km² of tenements with 6 active Mining and Prospecting licences and 1 Exploration licence under application. At the core of this landholding is a 6.4km² group of contiguous tenements which host the historic First Hit gold mine.

Prior to closure of the First Hit gold mine by Barra Resources in 2002 and at a time of depressed gold prices of US\$ 320/oz, the First Hit mine produced ~30koz ounces of gold at an average grade of ~7.7g/t Au. No modern exploration activity has been conducted in the past 18 years and creates a significant opportunity for Viking. The Company is focused on delivering exploration programmes to test near mine extensions and regional targets around the **First Hit Project** with the objective of defining fertile structures and discovering gold ounces.

Examples of the high-grade nature of the mineralisation previously drilled at First Hit include:

- 4.9m at 64.8g/t Au from 62.1m (FHU045)¹
- 3m at 77.6g/t Au from 224.0m (BFH030)¹
- 4m at 26.1g/t Au from 58.0m (BFH005)¹

The Project area is well serviced by infrastructure and is located 50km west of the sealed Goldfields highway and the township of Menzies. The nearest operating Gold Processing Plant is the Davyhurst Mill 50km to the south, owned and operated by Ora Banda Mining (ASX:OBM). The nearest operating gold mine is the Riverina open pit, located 8km south of the First Hit gold mine, owned by OBM.

The Company also has projects located in Ghana. Viking is currently undergoing legal proceedings to secure costs and interest associated with the sale of the Akoase project in Ghana.

Forward-Looking Statements

This document may include forward-looking statements. Forward-looking statements include, but are not limited to, statements concerning Viking Mines Limited's planned exploration program and other statements that are not historical facts. When used in this document, the words such as "could," "plan," "estimate," "expect," "intend," "may", "potential," "should," and similar expressions are forward-looking statements. Although Viking Mines Limited believes that its expectations reflected in these forward-looking statements are reasonable, such statements involve risks and uncertainties and no assurance can be given that actual results will be consistent with these forward-looking statements. **Competent Persons Statement**

Information in this release that relates to historical Exploration Results on the Western Australian projects is based on information compiled by Mr Ian Stockton, who is a Member of the Australian Institute of Mining and Metallurgy (AusIMM). Mr Stockton is a full-time employee of CSA Global. Mt Stockton is engaged by Viking Mines Ltd as an independent consultant. Mr Stockton has sufficient experience which is relevant to the style of mineralisation and type of deposit under consideration and to the activity being undertaken to qualify as a Competent Person as defined in the 2012 Edition of the 'Australasian Code for Reporting of Exploration Results, Mineral Resources and Ore Reserves'. The exploration results were first reported to ASX on 26 November 2020. The Company confirms that it is not aware of any new information or data that materially affects the information and all material assumptions and technical parameters underpinning the estimates continue to apply and have not materially changed. The Company confirms that the form and context in which the Competent Persons' findings are presented have not been materially modified from the original.



APPENDIX 1 - JORC TABLES

COMPETENT PERSONS STATEMENT

Information in this release that relates to new Exploration Results on the Western Australian projects is based on information compiled by Mr Ian Stockton, who is a Member of the Australian Institute of Mining and Metallurgy (AusIMM). Mr Stockton is a full-time employee of CSA Global. Mt Stockton is engaged by Viking Mines Ltd as an independent consultant. Mr Stockton has sufficient experience which is relevant to the style of mineralisation and type of deposit under consideration and to the activity being undertaken to qualify as a Competent Person as defined in the 2012 Edition of the 'Australasian Code for Reporting of Exploration Results, Mineral Resources and Ore Reserves'. Mr Stockton consents to the inclusion in the release of the matters based on his information in the form and the context in which it appears.

JORC Table 1

Criteria	JORC Code explanation	Commentary
Sampling techniques	Nature and quality of sampling (e.g. cut channels, random chips, or specific specialised industry standard measurement tools appropriate to the minerals under investigation, such as downhole gamma sondes, or handheld XRF instruments, etc.). These examples should not be taken as limiting the broad meaning of sampling.	Historical Surface Geochemistry Several companies have undertaken surface exploration through the history of the tenement including Riverina Gold, Croesus Gold, WMC, Barminco and Barra Gold. A total of 24,289 samples have been collected, however CSA Global has limited information on these surveys apart from WMC and Barminco, as described below. WMC mining completed several phases of soil geochemistry between 1990 and 1992 with 2,836 samples collected. This included: • Stream sediment geochemistry from active streams from contemporary lags within stream beds. • 2 kg pan concentrate samples collected from trap sites in active drainage channels. • Soil samples collected from 5-15 cm depth or 15-30 cm depth depending on soil thickness and passed through -10#, +36#, -80# or 120# meshes. • Surface soil sampling was sieved through a 6 mm mesh. Barminco Pty Ltd undertook 2 geochemical soil geochemistry programs on the northern part of M30/99 between 1995 and 2000. The first soil survey completed was designed to test areas of residual soil and outcrop -80 mesh soil samples were collected on a 50 m x 50 m spaced grid and analysed for gold and arenic. In areas of transported cover, a preliminary 100 m x 400 m spaced auger soil sampling program was undertaken. The details of the sampling methods and horizons tested for the -80# mesh soil sampling and auger sampling are not described. WMC collected inorstone float rock chip sampling between 1996 and 2002, though the number of samples collected is unknown. Rock chips are described as being collected also taken in areas with cover, laterite deve



eria	JORC Code explanation	Commentary
		Percussion samples were split at the drill sites and a 2-5 kg sample was taken for processing and analysis. Probable waste zones were sampled by compositing over 2-4 metres and individual samples were retested if the composites were anomalous. Diamond drill core from was split length ways and half was used for initial analysis whilst the remaining half was used for reference material (kept used for metallurgical testing as required).
		<u>Historical Underground Ore Control and Definition</u> : Underground resource definition drilling using drill core provided solid core samples for analysis. During mining operations face channels and production drill holes were used to assist with ore definition and control. Whole core was sampled from UG drill core. <u>Historical Underground Face Sampling</u>
		As drives advanced Barminco geologists/technicians carried out rock chip sampling across the exposed drive face. Not all drive advance faces were mapped or sampled. The sampling was treated similarly to a drill hole although typically undertaken as a 'channel' rock chip sample along a pre-determined line at right angles to the dip of the vein structures/mineralisation. The face was mapped and significant geological features recorded. The sample line attitude (dip), sample number, sample length, and sample lithology recorded. In addition, the assay result for gold (Au) were recorded following receipt.
		Summary of Current VKA 2021 RC Exploration Drilling and Sampling RC samples are collected at the drill rig during the drilling process. Samples are collected from a cone splitter by placing a calico bag across the two sample apertures as well as a bucket under splitter to collect the reject. Samples are collected every metre drilled with the reject being dumped on the ground and the two calicoes being placed on top. Each of the calico sample bags are between 2 and 3kg in weight with one being collected for assay at Intertek laboratories in Kalgoorlie for 50g fire assay analysis. The Competent Person considers these sampling methods appropriate for this style of mineralisation.
	Include reference to measures taken to ensure sample representivity and the appropriate calibration of any measurement tools or systems	Historical Information The entire RC sample was collected and sampled at the drill rig; samples from diamond drilling were subsampled in a core handli facility. Diamond and RC field duplicates were taken on selected intervals within the interpreted mineralised horizons to measure representativity of sample splits. Historical Underground Face Sampling No information is provided in available reports to ascertain the representivity of the face sampling, though some face maps show
	used.	both selective and mark ups for sampling lines across the lode. No information has been located relating to QAQC procedures suc as duplicate sampling, certified standards or laboratory repeats or standards. <u>Summary of Current VKA 2021 RC Exploration Drilling and Sampling</u> RC sample recovery is monitored for excessive sample loss and recorded to ensure sample representivity. The Competent Person considers these sampling methods appropriate for this style of mineralisation.
	Aspects of the determination of mineralisation that are Material to the Public Report. In cases where 'industry standard' work has been done this would be relatively simple (e.g. 'reverse circulation drilling was used to obtain 1 m samples from which 3 kg was pulverised to produce a 30 g charge for fire assay'). In other cases more explanation may be required, such as where there is coarse gold that has inherent sampling problems. Unusual commodities or mineralisation types (e.g. submarine nodules) may warrant disclosure of detailed information	<u>Historical Sample Preparation</u> Sample preparation for RC and diamond drilling consisted of coarse crushing a maximum of 3 kg of the submitted sample, pulverising to >85% passing 75 microns and homogenising the pulp for all sample types. 50 g sample sizes were chosen for analysis of gold, with fire assay fusion and detection by atomic absorption spectrometry (AAS). <u>Historical Underground Face Sampling</u> Available reports indicate gold distribution is often erratic and visible Au noted in many face samples. It is not known what steps were taken to address the issue of 'nuggety' Au and sample bias. Face sampling appears to have been both selective and along sampling lines on face maps.



Criteria	JORC Code explanation	Comme	ntary									
		RC sample for fire assa	analysis: RC ıy.	drilling wa		otain a 1m d	composite	sample fror			ed to produc mineralisati	_
		50 UG DDH RC samples Surface dia	ta over the holes, with were colle mond core	an addition cted using a drilling utili	nal 504 UG a face-samp	face channe ling, 4.5-ine size (50.6 i	el samples ch diamete mm) drill b	(collected a r bit via the it. The core	is horizonta inner retui diameter f	al channels a rn tube to a or undergro	mond holes, across the o sample split ound drilling	re drive hea tter.
		F	С	DE	ЭН	RA	NВ	UG_	DDH	UG_	CNHL	Total
Drilling techniques	Drill type (e.g. core, reverse circulation, open-hole hammer, rotary air blast, auger, Bangka, sonic, etc.) and details (e.g. core diameter, triple or standard tube, depth of diamond tails, face-sampling bit or	Reverse C	irculation	Surface Dia Dril	mond Core ling	Rotary Air Blast		-	nd Diamond Drilling		ground ce Sampling	-
	other type, whether core is oriented and if so, by what method, etc.).	holes & (m)	% of total	holes & (m)	% of total	holes & (m)	% of total	holes & (m)	% of total	holes & (m)	% of total	-
		187	23%	3	0%	55	7%	50	6%	504	63%	799
		The curren	RC explora	ition progra	2% Exploration amme is pla to conclude	nned to cor			7% or 6,500m.	2,094 The program	7%	31,052 enced at the
Drill sample recovery	Method of recording and assessing core and chip sample recoveries and results assessed.	Historical InformationNo documentation regarding the measurement of drill core or RC recoveries could be found in the various reportthe available data. The following comment is extracted from the 2001 First Hit Mine Ore Resource and Mining Rrecoveries throughout the drilling programs has been excellent (majority greater than 80%) with no major problCSA Global briefly reviewed historical drill core stored on site (holes un-labelled) and core photographs of under(FHU001, FHU019, FHU041, FHU044, FHU045, FHU046, FHU052, FHU055) and noted that core was in good concintervals of unbroken core and no evidence of poor recoveries.CSA Global through examining core photos is satisfied that core recoveries were adequate though better documoriginal project owners in this regard would have been more conclusive.Summary of Current VKA 2021 RC Exploration Drilling and SamplingRC drilling recoveries are visually estimated and recorded as part of geological logging process.The Competent Person considers the recovery measurement methods appropriate for this style of mineralisatio					eport: "Sam ems encoun ground drill tion with lo entation by					
	Measures taken to maximise sample recovery and ensure representative nature of the samples.	Historical Information Sampling techniques were chosen as appropriate for ground conditions to maximise sample recovery. There is no additional record of measures in place to maximise recovery.										



Criteria	JORC Code explanation	Commentary
		Summary of Current VKA 2021 RC Exploration Drilling and Sampling RC drilling sample recovery is monitored to ensure representivity of the samples. Drilling used standard drilling equipment and procedures that are suitable to maximise sample recovery and the representative nature of the samples. The Competent Person considers these sampling techniques and measures to ensure representivity appropriate for this style of mineralisation.
	Whether a relationship exists between sample recovery and grade and whether sample bias may have occurred due to preferential loss/gain of fine/coarse material.	Historical Information Insufficient information on sample recovery is available to establish whether a relationship between sample recovery and grade exists. Summary of Current VKA 2021 RC Exploration Drilling RC drilling used standard drilling equipment and procedures that are suitable to maximise sample recovery and the representative nature of the samples. The Competent Person considers there to be a potential sampling bias related to the recovery/sampling at the First Hit mineralisation with RC drilling, however the method is suitable for exploration drilling.
Logging	Whether core and chip samples have been geologically and geotechnically logged to a level of detail to support appropriate Mineral Resource estimation, mining studies and metallurgical studies.	Historical InformationAll RC and diamond drillholes were geologically logged to an industry standard appropriate for the mineralisation present at the project.All RC drill chip samples were geologically logged at 1 m intervals from surface to the end of each drillhole.Diamond core was photographed, and RC chips were retained in chip trays for future reference.Ausdrill completed three, NQ2 diamond drill holes at the First Hit deposit for geotechnical assessment prior to mining. The holes were designed in consultation with Golder Associates Pty Ltd and were targeted into the mineralised zones and continued on average 30 m into the footwall to assess the likely ground conditions for the decline and ore accesses. Approximately 70 metres of core was drilled for each hole allowing the hanging wall, the ore zone and the footwall zone to be assessed. Golders Associates Pty Ltd were commissioned to undertake the geotechnical assessment.The Competent Person considers that the level of detail is sufficient for geotechnical studies. Historical Underground Face Sampling The underground face samples were used to guide mine development. Due to the lack of information regarding the quality of the face samples these should be regarded as qualitative only and can only be used to provide an indicative guide as the presence or otherwise of mineralisation.Summary of Current VKA 2021 RC Exploration Drilling and Sampling RC sample logging of rock chips samples from drill cuttings are undertaken as a first pass indication of potential gold and multi- element anomalism. Samples of rock chips from drill cuttings were logged by the geologist in the field, for parameters including, depth, colour, grain size, weathering, lithology, alteration, rock fabric and the presence of minerals potentially related to mineralisation including quartz and sulphides. <br< td=""></br<>
	Whether logging is qualitative or quantitative in nature. Core (or costean, channel, etc.) photography.	Historical Information Lithological logging is qualitative in nature. Logged intervals were compared to the quantitative geochemical analyses to validate the logging. The Competent Person considers that the availability of qualitative and quantitative logging has appropriately informed the geological modelling, including weathering and oxidation, water table level and rock type.
JD)		



Criteria	JORC Code explanation	Commentary
		<u>Historical Underground Face Sampling</u> The logging of the underground face samples is qualitative only. <u>Summary of Current VKA 2021 RC Exploration Drilling and Sampling</u> Logging RC drilling is qualitative in nature. RC samples were photographed in chip trays. The Competent Person considers the logging methods appropriate for this style of mineralisation.
	The total length and percentage of the relevant intersections logged.	Historical Information The total length of all drilling was geologically logged. Historical Underground Face Sampling The underground face sampling hardcopy plans indicate in the majority of cases the face was sketch mapped and the 'channel' geologically logged with the sample length or interval recorded. Summary of Current VKA 2021 RC Exploration Drilling and Sampling All RC drilling was geologically logged for lithology, alteration and mineralisation including panning for coarse gold typical of the mineralised system. The Competent Person considers the logging methods appropriate for this style of mineralisation.
	lf core, whether cut or sawn and whether quarter, half or all core taken.	Historical Information Diamond core was cut into two halves using a diamond core saw for surface drilling. One of the halves was placed into a numbere calico bag, which was tied and placed in a plastic/poly-weave bags for assaying. Underground DDH samples were whole core sampled. <u>Summary of Current VKA 2021 RC Exploration Drilling and Sampling</u> No Diamond drilling is being undertaken in the current drilling program
Subsampling techniques and sample preparation	lf non-core, whether riffled, tube sampled, rotary split, etc. and whether sampled wet or dry.	Historical Information RC samples were collected via a splitter to yield sub samples of approximately 3 kg from a 1 m downhole sample length. Expected waste zones were initially sampled as 2 m or 4 m composites and later resampled at 1 m intervals if anomalous assay results were returned. Re-sampling was undertaken using the spear sampling method Summary of Current VKA 2021 RC Exploration Drilling and Samples of approximately 3 kg from a 1 m downhole sample length. Two sub-samples are collected via a cone splitter to yield dry sub samples of approximately 3 kg from a 1 m downhole sample length. Two sub-samples are collected from every 1m downhole interval with the second sub sample being collected if re-samplir is required at a later date. Gold panning is being undertaken as part of the logging process to identify visible gold to assist with ongoing drill targeting.
	For all sample types, the nature, quality and appropriateness of the sample preparation technique.	Historical Information The Competent Person considers the historical methods described as appropriate for this style of mineralisation. <u>Summary of Current VKA 2021 RC Exploration Drilling and Sampling</u> The Competent Person considers the current methods and processes as described in previous sections as appropriate for this style of mineralisation.
	Quality control procedures adopted for all subsampling stages to maximise representivity of samples.	Historical Information CSA Global were unable to establish QAQC processes involving the use of CRM, including blanks and standards. The following is described from the First Hit Mine Ore Resources and Mining Report, 2001 and indicates duplicates were used to inform the resource model.

ST.



Criteria	JORC Code explanation	Commentary
		 "Several samples were often submitted for each positive assay. These were taken on site and submitted to the same laboratory under a different sample number and then assayed using the same technique. An average of these results for each interval has been used within the ore resource calculations". CSA Global does not consider the above process to be suitable as a form of QAQC. The lack of CRMs is not industry practice. CSA Global recommends the application of industry standard QAQC to all future drilling programs. <u>Historical Underground Face Sampling</u> CSA Global were unable to establish QAQC processes involving the use of CRM, including blanks and standards. <u>Summary of Current VKA 2021 RC Exploration Drilling and Sampling</u> No sub sampling has been applied to the current RC drill programmes. Other than selective panning for gold to assist with targeting. The Competent Person considers the current methods of sampling as described as appropriate for this style of mineralisation.
	Measures taken to ensure that the sampling is representative of the in-situ material collected, including for instance results for field duplicate/second-half sampling.	Historical Information See comments above regarding the use of duplicates by Barminco. Several samples were often submitted for each positive assay. These were taken on site and submitted to the same laboratory under a different sample number and then assayed using the same technique. An average of these results for each interval has been used within the ore resource calculations. <u>Historical Underground Face Sampling</u> CSA Global were unable to establish representivity of the face samples or the use of field duplicates or assaying of sample splits. <u>Summary of Current VKA 2021 RC Exploration Drilling and Sampling</u> Field duplicates were collected from the cone splitter for every metre drilled. The second sample was selected as a duplicate on an ad-hoc basis either by trying to obtain a roughly 1:25 sample ratio or if the geologist identified a particular sample to be used as a duplicate. The Competent Person considers the current methods and processes described as appropriate for this style of mineralisation.
	Whether sample sizes are appropriate to the grain size of the material being sampled.	Historical Information The First Hit Project mineralisation and targets within the associated tenements are expected to be coarse grained and nuggety gold. Further exploration will need to consider the grain size of gold and distribution of particles. No previous petrology reports were found, and future work will include petrological studies in the early stage of exploration. Historical Underground Face Sampling No information is available re sample size. The mineralisation is known to include nuggety visible Au. Summary of Current VKA 2021 RC Exploration Drilling and Sampling The RC drilling is aiming to detect gold anomalism and the sample sizes are considered appropriate to the grain size of the material being sampled given the style of mineralisation being targeted. Sampling of prospective horizons by panning is being undertaken. The Competent Person considers the current methods and processes described as appropriate for this style of mineralisation.
Quality of assay data and laboratory tests	The nature, quality and appropriateness of the assaying and laboratory procedures used and whether the technique is considered partial or total.	Historical Information 7,865 samples were prepared for Fire Assay and tested by Kalgoorlie Assay Laboratory. There are incomplete records for the remaining 2,150 samples. Fire Assay is considered a total digest and whilst generally appropriate for the type of mineralisation, cyanide bottle roll leach test work may be recommended for exploration should coarse gold be encountered in future exploration. Historical Underground Face Sampling No information is available with respect to the quality of the face samples. The analytical techniques to be used for the 2021 RC drilling programme samples include:



Criteria	JORC Code explanation	Commentary
		Fire Assay method (50g charge) for gold, four acid digest with ICP-MS/OES finish for 60 elements, and pXRF method for 34 elements. The analytical technique for Au is considered total with the rest being mostly partial. The Competent Person considers the current methods and processes described as appropriate for this style of mineralisation.
	For geophysical tools, spectrometers, handheld XRF instruments, etc., the parameters used in determining the analysis including instrument make and model, reading times, calibrations factors applied and their derivation, etc.	Historical Information No non-destructive tools or devices are recorded as being used. Summary of VKA 2021 Exploration AC and Diamond Drilling A pXRF survey has been completed in the field using a handheld instrument by Bruker, the S1 Titan 800 model. The measurements were completed in three ranges (Exploration Mode) with 20 counts per range. Autocalibration measurements were used for reading checks and adjustments. The same tools are planned to be used when required in the RC drilling progamme. The Competent Person considers the current methods and processes described as appropriate for this style of mineralisation.
	Nature of quality control procedures adopted (e.g. standards, blanks, duplicates, external laboratory checks) and whether acceptable levels of accuracy (i.e. lack of bias) and precision have been established.	Historical Information CSA Global has not been able to obtain the original assay certificates for exploration and resource drilling on the First Hit Project tenements. As recorded in the QC procedure section duplicates were used as a way of informing the resource model. For future exploration it is recommended that standard CRMS, blanks and duplicates be used for QAQC. Underground Face Sampling No information is available with respect to QAQC procedures. Summary of Current VKA 2021 RC Exploration Drilling and Sampling The QAQC procedures for the RC drilling program consists of the analyses of certified standards (every 25 samples) and blanks (every 25 samples). Assay results are still pending. The Competent Person considers the QAQC described as appropriate for this style of mineralisation.
Verification of sampling and assaying	The verification of significant intersections by either independent or alternative company personnel.	Historical Information Due to the samples being sampled and collected 20 years ago, independent verification is difficult and has not been undertaken. CSA Global recommend unpacking the remaining drill core on site and reviewing the geology, alteration, structure and mineralisation. <u>Underground Face Sampling</u> No independent verification has been undertaken so far, however the hardcopy plan data is being entered into a database, which will facilitate checking of assay data presented on the face sampling plans against that recorded in Barminco and Barra Resources reports. Summary of Current VKA 2021 RC Exploration Drilling and Sampling No independent verification of drilling and sampling, however similar protocols are being applied as per previous RC drilling programs The Competent Person considers the process described as appropriate.
	The use of twinned holes.	Historical Information No twin drilling has been undertaken; however, significant reported underground development and sampling has verified the information provided by the surface drilling. Summary of Current VKA 2021 RC Exploration Drilling and Sampling There are no twinned holes planned in the-Current program-

s-t-l



Criteria	JORC Code explanation	Commentary
		The Competent Person considers the process described as appropriate, though twinning of RC holes with diamond drilling may be appropriate given the visible gold observed in RC samples to avoid potentially overstating the down hole intervals in the RC intervals.
	Documentation of primary data, data entry procedures, data verification, data storage (physical and electronic) protocols.	Historical Information The data entry, storage and documentation of primary data was completed in Microsoft Access databases and assembled by CSA Global into a central database for future purposes. The majority of the data reviewed by CSA Global has been summarised from primary sources. Underground Face Sampling No independent verification has been undertaken so far, however the hardcopy plan data is being entered into a database, which will facilitate checking of assay data presented on the face sampling plans against that recorded in Barminco and Barra Resources reports. The face sampling data is presented as a series of Tables in Barra Resources report –'Final Mine Report, 2002' and submitted to DMIRS. Summary of Current VKA 2021 RC Exploration Drilling and Sampling Primary data for drill cuttings, including sample number, depth, colour, grain size, weathering, lithology, alteration, rock fabric and the presence of minerals potentially related to mineralisation including quartz and sulphides, were collected in the field and entered into a protected spreadsheet which was then uploaded into relational database. The Competent Person considers the process described as appropriate
	Discuss any adjustment to assay data.	No adjustments or calibrations have been made to any assay data.
ocation of data points	Accuracy and quality of surveys used to locate drillholes (collar and downhole surveys), trenches, mine workings and other locations used in Mineral Resource estimation.	Historical InformationAll drill hole collars were surveyed by differential global positioning system (DGPS) or by the mine operations survey equipment.The following extract from the 2001 First Hit Mine Ore Resource and Mining report states the following:Down hole surveying of drill holes were undertaken on the majority of holes whilst being drilled. This has enabled only dip reading to be collected as the instrument was used within the drill string. Several programs of downhole surveying using a single shotEastman camera have been completed for all available holes in the First Hit area and have been incorporated into the database.Where downhole surveys were unavailable due to the collapse of the hole, survey estimates at regular intervals have been appliedThese are based on the deviation of the surrounding drill holes. Drill holes greater than 100 m in depth deviated consistently in thazimuth to the southwest (against rotation). The dip angle in most cases steepened and in some of the deeper holes this was quitdramatic. Drill string stabilizers were tried at various times in an attempt to help alleviate this problem, but no consistent resultwere achieved.Historical Underground Face SamplingThe location of face sampled was recorded by mine surveyors. The face samples were used to guide mine development. It is unknowthe extent the face sample data was used in Mineral Resource estimates.Summary of Current VKA 2021 RC Exploration Drilling and Sampling-SurveysThe collar positions will be surveyed using a differential GPS with an accuracy of +/-0.5m. The downhole azimuth and dip will besurveyed using a Reflex Easy Gyro tool with an accuracy of +/- 1 degree for the azimuth and +/-0.1 degrees for the dip.The Competent Pe
	Specification of the grid system used.	<u>Historical Information</u> Topographic data for the mine drilling were captured in MGA Zone 51 grid. A local grid has been established at First Hit, which orthogonal to the known mineralised trend of the area (020 degrees). The grid orientation is at 290 degrees magnetic which optimal for this deposit. The conversion from local to AMG 84 grid is presented in the table below.

T-T-I



	Criteria	JORC Code explanation	Commentary
			Local AMG 84 Northing Easting RI Northing Easting RI Point1 40020 10000 448.991 6714690.694 265409.570 448.991 Point2 40201.7 10000 442.716 6714861.448 265471.014 442.716 Summary of Current VKA 2021 RC Exploration Drilling and Sampling The GDA94 Zone 51 datum is used as the coordinate system. Easting Figure 1
		Quality and adequacy of topographic control.	Historical topographic Information Historical survey work for the First Hit Mine was conducted via differential global positioning system (DGPS) and is appropriate as an industry standard method. A topographic surface used for coding the block model was built from a system using a detailed drone survey. The Competent Person considers that the surface is suitable for future exploration activities. Summary of Current VKA 2021 RC Exploration Drilling and Sampling The DTM and collar locations for the RC drilling were located by differential GPS. The Competent Person considers the processes for diamond collar and aircore collar locations as appropriate.
	1D 20	Data spacing for reporting of Exploration Results.	Historical Information The majority of the data on the tenements is surface geochemistry which are adequate for defining anomalies for future exploration. Summary of Current VKA 2021 RC Exploration Drilling and Sampling RC drilling is being undertaken on an irregular 40x40m, or 80x40m spacing to test specific targets and extensions of mineralisation identified in historical drill holes. The Competent Person considers the data spacing for diamond drilling, RC and aircore drilling appropriate for reporting exploration results.
	Data spacing and distribution	Whether the data spacing and distribution is sufficient to establish the degree of geological and grade continuity appropriate for the Mineral Resource and Ore Reserve estimation procedure(s) and classifications applied.	Historical Information Existing drilling on the periphery of historically mined areas is suitable for defining additional drill targets laterally, down dip and in the near surface environment. <u>Summary of Current VKA 2021 RC Exploration Drilling and Sampling</u> The RC drilling is considered appropriate for exploration drilling for this type of deposit and no resources are currently being estimated.
9		Whether sample compositing has been applied.	Historical Information Sample composting was applied in initial exploration drilling at the First Hit Project and always followed up by detailed sampling at 1 m interval, or less for core drilling. Summary of Current VKA 2021 RC Exploration Drilling and Sampling No sample compositing has been applied for RC drill samples. The Competent Person considers the sampling to be appropriate for this stage of exploration.
	Orientation of data in relation to geological structure	Whether the orientation of sampling achieves unbiased sampling of possible structures and the extent to which this is known, considering the deposit type.	Historical Information The regular spaced drilling on consistent sections, and the orientations orthogonal to the strike of the lodes, has provided consistent support to intersections of mineralisation to eliminate any bias or influence of hole angles on grades.
	JD		



Criteria	JORC Code explanation	Commentary
		Summary of Current VKA 2021 RC Exploration Drilling and Sampling
		RC drilling is predominately orthogonal to the strike of the structural trends and mineral system. Understanding the geometry of
		the mineralised trends is managed through incorporating as much of the underground mapping and historical drilling as possible
		as well as regional data sets. Additionally, all RC holes are oriented to understand and measure the variability of structures and
>>		mineralisation.
		The Competent Person considers the processes for as appropriate.
		Historical Information
	If the relationship between the drilling orientation and the orientation	No relationship has been noted between drillhole orientation and mineralisation.
	of key mineralised structures is considered to have introduced a	Summary of Current VKA 2021 RC Exploration Drilling and Sampling
	sampling bias, this should be assessed and reported if material.	At this stage in the exploration the RC drilling is considered by the Competent Person not to have introduced a sampling bias.
		However as drilling continues, this is an aspect with coarse gold observed in core and RC drilling requires ongoing evaluation
		Historical Information
		The competent person is unaware of measures taken to ensure sample security during past exploration. Chain of custody
		procedures are recommended for future exploration.
Sample security	The measures taken to ensure sample security.	Summary of Current VKA 2021 RC Exploration Drilling and Sampling
715		Samples derived from the RC drilling were collected and stored by site personnel at a designated lay-down area on site. These
		samples were transported to Intertek laboratories in Kalgoorlie by site personnel or Pitbull transport.
		The Competent Person considers the processes for diamond collar and aircore collar orientations as appropriate.
()		Historical Information
UU		No external audit of sampling techniques and data could be sourced from the documents provided to CSA Global.
Audits or reviews	The results of any audits or reviews of sampling techniques and data.	Summary of Current VKA 2021 RC Exploration Drilling and Sampling
		No external audits or reviews have yet been undertaken on the sampling data however the competent person is satisfied with the
		processes employed. The analytical data have yet to be received.

JORC 2012 Table 1 Section 2 - Reporting of Exploration Results

Criteria	JORC Code explanation	Commentary		
Mineral tenement and land tenure status	Type, reference name/number, location and ownership including agreements or material issues with third parties such as joint ventures, partnerships, overriding royalties, native title interests, historical sites, wilderness or national park and environmental settings.	-	1:100,000 topographic map sheets Status LIVE LIVE LIVE LIVE	Holder Red Dirt Mining Pty Ltd Red Dirt Mining Pty Ltd Red Dirt Mining Pty Ltd
		P30/1120	Live – undergoing transfer to Viking	Australia Menzies Emeralds Pty Ltd



Criteria	JORC Code explanation	Commentary					
		P30/1137	LIVE	Red Dirt Mining Pty Ltd			
		P30/1144	LIVE	Red Dirt Mining Pty Ltd			
		E29/1131	PENDING	Viking Mines Ltd			
		E29/1133	PENDING	Viking Mines Ltd			
		E30/0529	PENDING	Viking Mines Ltd			
		P29/2652	PENDING	Viking Mines Ltd			
		P30/1126 is subject to a 1% Net S Red Dirt Mining are not aware of <u>Native Title, Historical sites and W</u> Archaeological and ethnographic an examination of the existing et	melter Royalty with Austra any material 3rd party inte <u>vilderness</u> studies were undertaken fo hnographic data base per	re undertaken for M30/99 prior to further development in 2001. These studies involve c data base pertaining to the mining area and an examination of known ethnographi			
		site distribution. The studies concluded that it was unlikely that the developments will impact any sites of Aboriginal This information was submitted to the Department of Aboriginal Affairs. A recent search of the Department of Aboriginal Affairs (DAA) Heritage Inquiry System indicates there are no registe Heritage Sites identified within any tenement covered under this MCP (DAA 2019). The mining lease was granted prior to the Native Title Act being enforced.					
	The security of the tenure held at the time of reporting along with any known impediments to obtaining a licence to operate in the area.			g Pty Ltd. a wholly owned subsidiary of Viking Mines Ltd.			
Exploration done by other parties	Acknowledgment and appraisal of exploration by other parties.	Western Australia gold rush. Arth Tom and Arthur worked the min- worked the mine until Bill's death and then his son George operated George's daughter in late 1996. Regional exploration activities we 1996 including geochemical samp purpose of defining broad geoche From 1996 to 2002 exploration ar Barminco Pty Ltd undertook geo combinations of multielement geochemistry.	ur and Tom Evans founded e until Tom sold his share in 1954. George Vujcich Se d the mine intermittently of re undertaken by Western ling, lag sampling and augo mical anomalies. Ind development was under chemical soil geochemistr geochemistry were com	ined since 1886 with the arrival of prospecting parties during the initial d the First Hit gold mine in 1938. e to Riverina station owner Bill Skathorpe in late 1953. Arthur and Bill enior bought the mine from Arthur and Bill's estate in late 1955. George over a 40-year period. Barminco purchased the First Hit tenement from a Mining Corporation (WMC) and Consolidated Gold Operations prior to er programs. The programs covered the various regolith features with a rtaken by Barra Resource or Barminco. ry on the northern part of M30/99 between 1995 and 2000. Various pleted historically, ranging from gold-only assays to 42 element ure and production report provides an insight to the exploration and			

FF-



Criteria	JORC Code explanation	Commentary
		 <i>"Barminco Pty Ltd acquired the First Hit tenement in August 1996, with the objective of exploring for and developing moderate sized high grade gold deposits. Because of Barminco's mining and exploration activities at Two Boys, Karonie, Jenny Wren, Gordon Sirdar and Bacchus Gift mines the period between August 1996 and June 2000 saw only intermittent work at First Hit. Twenty RC drill holes were completed demonstrating the potential for high-grade underground resources.</i> The First Hit deposit was effectively discovered in June 2000 with drill hole BFH 025 which returned 3 zones of mineralisation including 5m @ 60 g/t, 7m @ 9.0 g/t and 2m @ 3.7 g/t". Barra Resources subsequently completed a 20 m x 25 m drill out to 240 m in depth, combined with a detailed feasibility study, culminating in the commencement of mining operations in August 2001. Barra Resources also completed RC drill programs at three prospects within the First Hit Project leases, referred to as First Hit North, First Hit South and Clarkes Well. Minor gold mineralisation was intersected in a small number of holes, but no further exploration was completed. The leases have since been owned by several companies and private operators without much additional exploration.
Geology	Deposit type, geological setting and style of mineralisation	The leases have been owned by several companies and private operators without much additional exploration. Regional Geology The area of interest lies on the 1:100,000 Riverina geological sheet 3038 (Wyche, 1999). The Mt Ida greenstone belt is a north-striking belt of predominantly metamorphosed (upper greenschist-amphibolite facies) mafic and ultramafic rocks that form the western boundary of the Eastern Goldfields geological terrane. The major structure in this belt is the Mt Ida Fault, a deep mantle tapping crustal suture that trends N-S and dips to the east. It marks the western boundary of the Kalgoorile Terrane ("2.7 Ga) of the Eastern Goldfields Province against the Barlee Terrane ("3.0 Ga) of the Southern Cross Province to the west. To the east the belt is bounded by the Ballard Fault, a continuention of the strike extensive Zuleika Shear. The Mt Ida belt is widely mineralised, predominantly with discordant vein gold deposits. Associated element anomalism typically includes copper and arsenic but neither have been identified in economic concentrations. There is some nickel sulphide mineralisation associated with the komatitie component of the supracrustal rocks and the area includes a locally significant beryl deposit sporadically mineralises. Small post-tectonic granitodis intrude the sequence with locally higher-grade metamorphic conditions. Structurally, the dominant features are north-striking, east-dipping reverse faults and associated anastomosing strain zones. A conjugate set of late brittle structures striking NE and NW is also evident. Uccal Geology The mineralisation exploited to date has typically been narrow mesothermal anastomosing veins. These frequently have strike and dip dimensions able to sustain small high-grade mining operations. Local Geology The mineralisation exploited



Criteria	JORC Code explanation	Commentary
		Wyche, S.1(1995). Geology of the Mulline and Riverina 1:100,000 Sheets. Geological Survey of Western Australia Grey, A.R (2002) Annual Technical Reporting, 1 July 2000 to 30 June 2001, E30/193, M30/99, M30/118, P30/869, P30/894, Riverin 1:100,000 Sheet 3038 Barra Resources Limited
Drill hole Information	 A summary of all information material to the understanding of the exploration results including a tabulation of the following information for all Material drill holes: easting and northing of the drill hole collar elevation or RL (Reduced Level - elevation above sea level in metres) of the drill hole collar dip and azimuth of the hole down hole length and interception depth hole length. If the exclusion of this information is justified on the basis that the information is not Material and this exclusion does not detract from 	A summary of the relevant drillhole information has been included in the body of the report.
15	the understanding of the report, the Competent Person should clearly explain why this is the case.	
Data aggregation methods	In reporting Exploration Results, weighting averaging techniques, maximum and/or minimum grade truncations (eg cutting of high grades) and cut-off grades are usually Material and should be stated. Where aggregate intercepts incorporate short lengths of high grade results and longer lengths of low grade results, the procedure used for such aggregation should be stated and some typical examples of such aggregations should be shown in detail. The assumptions used for any reporting of metal equivalent values should be clearly stated.	No Assay results have been received for the current program.
Relationship between mineralisation widths and intercept lengths	 These relationships are particularly important in the reporting of Exploration Results. If the geometry of the mineralisation with respect to the drill hole angle is known, its nature should be reported. If it is not known and only the down hole lengths are reported, there should be a clear statement to this effect (eg 'down hole length, true width not known'). 	The drilling programs at the First Hit deposit reported herein are variably oblique to the true width of the deposit. All drill holes are reported as down hole widths as the true width cannot be determined.
Diagrams	Appropriate maps and sections (with scales) and tabulations of intercepts should be included for any significant discovery being reported These should include, but not be limited to a plan view of drill hole collar locations and appropriate sectional views	All appropriate maps and plans are included in the body of the report.
Balanced reporting	Where comprehensive reporting of all Exploration Results is not practicable, representative reporting of both low and high grades and/or widths should be practiced to avoid misleading reporting of Exploration Results.	All appropriate information is included in the report.



	Criteria	JORC Code explanation	Commentary
	Other substantive exploration data	Other exploration data, if meaningful and material, should be reported including (but not limited to): geological observations; geophysical survey results; geochemical survey results; bulk samples - size and method of treatment; metallurgical test results; bulk density, groundwater, geotechnical and rock characteristics; potential deleterious or contaminating substances	There is no other substantive data to this release
			3D modelling of the regional geology and structure at the tenement scale is in progress.
C			The evaluation of all geochemical data is being evaluated to design additional exploration activities on the exploration tenements which may include geochemistry, RC and diamond drilling.
C	Further work	The nature and scale of planned further work (eg tests for lateral extensions or depth extensions or large-scale step-out drilling). Diagrams clearly highlighting the areas of possible extensions, including the main geological interpretations and future drilling areas, provided this information is not commercially sensitive.	Execution of the 2021 RC drill programme consisting of 65 holes for 6500m to be completed, results obtained and interpreted. This drill programme is underway and involves testing around step out hole VDD016 to test for new shoot potential, including additional systematic step out traverses to the north along the Frist Hit structural trend Programme design to test the depth extensions of the First Hit mineralisation. Four other target areas are scheduled to be tested including First Hit South, Twin Peaks, Jana's Reward and Emerald North.
Ć	5	areas, provided this mermation is not commercially sensitive.	In addition, assessment of the effectiveness of historical RC drilling in light of recent observation on poor sampling practices (4m composites) for narrow vein high-grade gold targets will commence and be tested through the completion of the 2021 RC drilling programme.
2			Incorporation of assay data into a regional structural model to define new targets for follow up and to provide support for the 4 target areas identified from the Air-Core programme.